
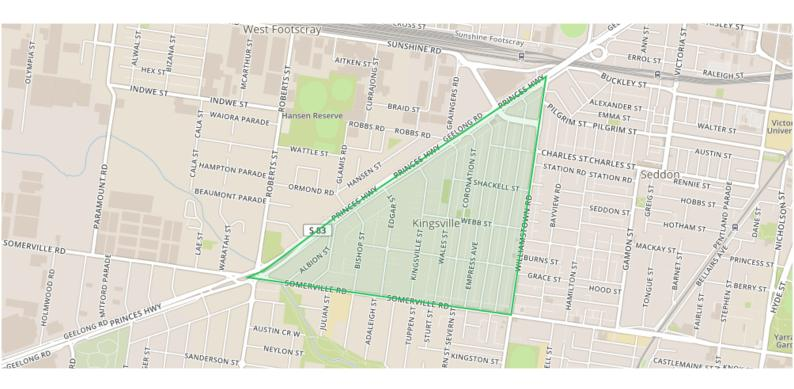
Suburb Report Kingsville VIC 3012



Kingsville VIC 3012



The size of Kingsville is approximately 0.7 square kilometres.

It has 1 park covering nearly 0.5% of total area.

The population of Kingsville in 2011 was 3,509 people.

By 2016 the population was 3,963 showing a population growth of 12.9% in the area during that time.

The predominant age group in Kingsville is 30-39 years.

Households in Kingsville are primarily couples with children and are likely to be repaying \$1800 - \$2399 per month on mortgage repayments.

In general, people in Kingsville work in a professional occupation.

In 2011, 59% of the homes in Kingsville were owner-occupied compared with 56.3% in 2016.



HouseCurrent Median

\$875,000



Unit Current Median

\$401,500



Listings last month

20



Recent Activity

Total sales last 12 months

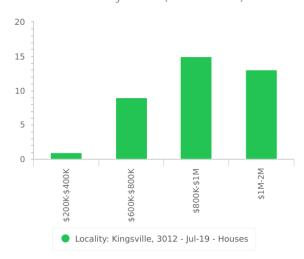
68

Why is recent activity important to me?

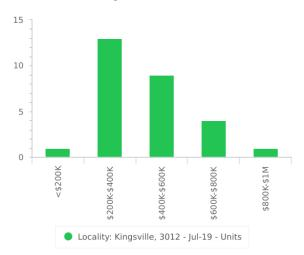
Recent sales activity provides insight into the current market condition. Many more sales than listings may indicate an undersupplied market, while conversely, more listings could indicate an over-supplied market with buyers in the driving seat.



Number Sold by Price (12 months)



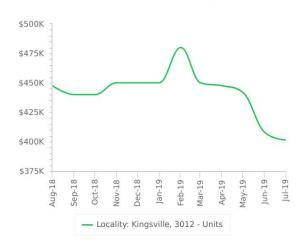
Number Sold by Price (12 months)







Median Sale Price (12 months)



comptongreen

Recent Sales

UNIT

3 BED 2 BATH 1 CAR

1/12 KINGSVILLE STREET KINGSVILLE VIC 3012

\$750,000

28/10/19



HOUSE

3 BED 2 BATH 2 CAR

70 WALES STREET KINGSVILLE VIC 3012

\$1,270,000

26/10/19





HOUSE

3 BED 2 BATH 1 CAR

131 WALES STREET KINGSVILLE VIC 3012

\$1,090,000

22/10/19





HOUSE

3 BED 2 BATH 1 CAR

125 WALES STREET KINGSVILLE VIC 3012

\$1,085,000

23/10/19



HOUSE

3 BED 2 BATH 1 CAR

45 CHIRNSIDE STREET KINGSVILLE VIC 3012

\$1,231,000

23/10/19



CoreLogic **UNIT**

2 BED 1 BATH 2 CAR

1 BISHOP STREET KINGSVILLE VIC 3012

\$521,500

19/10/19

comptongreen



UNIT

2 BED 1 BATH 1 CAR

9/17 KINGSVILLE STREET KINGSVILLE VIC 3012

\$405,000

23/09/19

HOUSE

4 BED 2 BATH 1 CAR

16 WILLIAMSTOWN ROAD KINGSVILLE VIC 3012

\$700,000

12/10/19







Aug 13

4 BED 2 BATH 0 CAR

22 EMPRESS AVENUE KINGSVILLE VIC 3012

\$1,187,500

21/09/19

HOUSE

2 BED 1 BATH 0 CAR

1/11 BISHOP STREET KINGSVILLE VIC 3012

\$470,000

UNIT

23/09/19

1 BED 1 BATH 1 CAR

5/22 BISHOP STREET KINGSVILLE VIC 3012

\$240,000

21/09/19

UNIT

comptongreen

Recent Listings



HOUSE 3 BED 1 BATH 1 CAR 128 CHIRNSIDE STREET KINGSVILLE VIC 3012





AGENT



HOUSE 4 BED 1 BATH CAR 267 GEELONG ROAD KINGSVILLE VIC 3012 **AUCTION**



UNIT 3 BED 1 BATH 2 CAR 3/357 GEELONG ROAD KINGSVILLE VIC 3012 \$750,000







UNIT 1 BED 1 BATH 1 CAR 4/256 SOMERVILLE ROAD KINGSVILLE VIC 3012 **AUCTION**

Rental Statistics



Median Rental Price



Rental Yield



Number of Rentals

\$560/w

3.15%

61

Median Weekly Rent Trends





comptong 'een



Compton Green HOBSONS BAY t. 03 9397 1600 INNER WEST t. 03 9314 1188

comptongreen.com.au

Prepared on 1 Nov 2019 by

Sales results and median prices are based on the latest statistical period available (1 Aug - 31 Jul 2019).

© 2019 Copyright RP Data Pty Limited, Local, State, Commonwealth Govt. All rights reserved. No reproduction, distribution, or transmission of the copyrighted materials at this site is permitted. The information provided is deemed reliable but not guaranteed.

© The State of Queensland (Department of Environment and Resource Management) 2012. Based on data provided with the permission of the Department of Natural Resources and Mines: [QVAS 2012)]. The Department of Environment and Resource Management makes no representations or warranties about accuracy, reliability, completeness or suitability of the data for any particular purpose and disclaims all responsibility and all liability (including without limitation, liability in negligence) for all expenses, losses and damages (including indirect or consequential damage) and costs which might be incurred as a result of the data being inaccurate or incomplete in any way and for any reason.